

Maps and Directions



SUMMER CAMP & CONFERENCE CENTER

> IMPACTING LIVES FOREVER

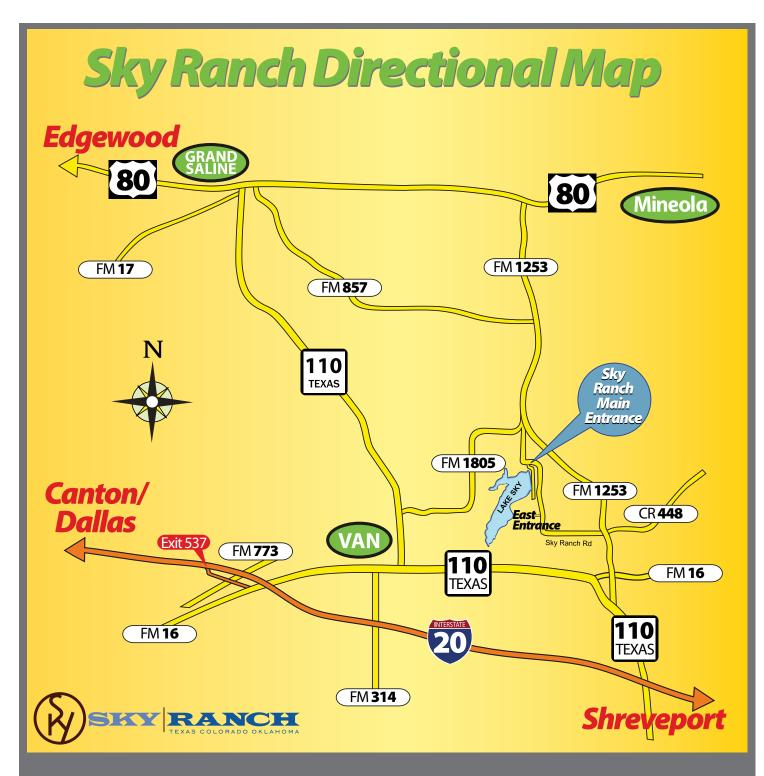




- VAN
- LINDALE
- MINEOLA
- TYLER



WWW.SKYRANCH.ORG 903.266.3300



From Dallas area / I-20 west of Van Exit #537 (FM773/FM16) Cross FR 773, 0.3 miles East (left) on FM16, 3.6 miles North (left) on TX 110, 1.3 miles

North (left) on TX 110, 1.3 miles East (right) on FM 1805, 4.9 miles South (right) on CR 448, 0.5 miles to Sky Ranch

Sky Ranch Christian Camps 24657 CR 448 - Van, TX 75790 www.SkyRanch.org / 903-266-3300

From Tyler Area / I-20 east of Van

Exit #548 (TX 110) North (right) on TX 110, 2.7 miles North (right) on FM 1253, 0.5 miles Straight on FM 1253, 5.2 miles South (hard left) on FM 1805, 0.5 miles South on CR 448, 0.5 miles to Sky Ranch

From Highway 80 east or west

South on FM 1253, 6.3 miles to FM 1805 South on FM 1805, 0.5 miles to CR 448 South on CR 448, 0.5 miles to Sky Ranch

From Houston

1.4 miles east on I-10 120 miles north on US 59 2.3 miles northwest on State Rte. 103 91.3 miles on US 69 Approximately 7 miles on I-20, exit #548 (TX 110) North (right) on TX 110, 2.7 miles North (right) on FM 1253, 0.5 miles Straight on FM 1253, 5.2 miles South (left) on FM 1805, 0.5 miles South on CR 448, 0.5 miles to Sky Ranch

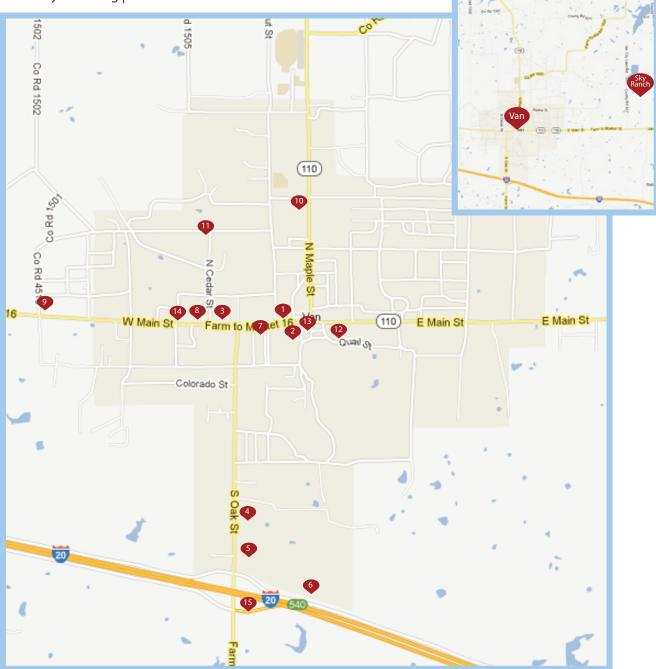


Van, Texas





www.SkyRanch.org | 903-266-3300



This map is provided as a complimentary service and in no way serves as an endorsement of any local business. Sky Ranch assumes no responsibility for the quality of service provided or product rendered from these establishments.

- 1. The Dinner Bell Cafe
- 2. Tele's Mexican Restaurant
- 3. Milano's Pizza
- 4. Sonic Drive-In
- 5. The Farmhouse Restaurant
- 6. Soulman's Bar-B-Que

Points of Interest

- 7. Dollar General
 8. Brookshire's Grocery & Pharmacy
 9. Hilliard Hardware
 10. New Way Mobil
 11. Van Automotive
- 12. Dentist
 13. ETMC Health Clinic
 14. US Post Office
 15. Access to I-20

The Dinner Bell

222 West Main Street Van, TX 75790 (903) 963-5200

DEPARTING SKY RANCH 1. Proceed west on Sky Ranch Rd toward Farm-To-Market 1805 2. Sharp left onto Farm-To-Market 1805 3. Slight left onto Co Rd 1805 N 4. Turn left onto TX-110 S 5. Turn right onto Farm to Market 16 W/W Main St Destination will be on the right

RETURNING

Proceed east on Farm to Market 16 E/W Main St toward S Pine St
 Take the 3rd left onto TX-110 N/N Maple St
 Continue to follow TX-110 N
 Turn right onto Co Rd 1805
 Continue onto Farm-To-Market 1805
 Sharp right onto Sky Ranch Rd
 Destination will be on the right

Tele's Mexican Restaurant

175 West Main Street Van, TX 75790 (903) 963-7600

DEPARTING SKY RANCH 1. Proceed west on Sky Ranch Rd toward Farm-To-Market 1805 2. Sharp left onto Farm-To-Market 1805 3. Slight left onto Co Rd 1805 N 4. Turn left onto TX-110 S 5. Turn right onto Farm to Market 16 W/W Main St Destination will be on the left

RETURNING

1. Proceed east on Farm to Market 16 E/W Main St toward S Fir St 2. Take the 3rd left onto TX-110 N/N Maple St Continue to follow TX-110 N 3. Turn right onto Co Rd 1805 4. Continue onto Farm-To-Market 1805 5. Sharp right onto Sky Ranch Rd Destination will be on the right

Milano's Pizza

488 West Main Street #102 Van, TX 75790 (903) 963-3430

DEPARTING SKY RANCH 1. Proceed west on Sky Ranch Rd toward Farm-To-Market 1805 2. Sharp left onto Farm-To-Market 1805 3. Slight left onto Co Rd 1805 N 4. Turn left onto TX-110 S 5. Turn right onto Farm to Market 16 W/W Main St Destination will be on the right

RETURNING

Proceed east on Farm to Market 16 E/W Main St toward S Pine St
 Take the 3rd left onto TX-110 N/N Maple St
 Continue to follow TX-110 N
 Turn right onto Co Rd 1805
 Continue onto Farm-To-Market 1805
 Sharp right onto Sky Ranch Rd
 Destination will be on the right

Sonic Drive-In

989 South Oak Street Van, TX 75790 (903) 963-4333

DEPARTING SKY RANCH 1. Proceed west on Sky Ranch Rd toward Farm-To-Market 1805 2. Sharp left onto Farm-To-Market 1805 3. Slight left onto Co Rd 1805 N 4. Turn left onto TX-110 S 5. Turn right onto Farm to Market 16 W/W Main St 6. Turn left onto Farm to Market 314/S Oak St Destination will be on the left

RETURNING

Proceed north on Farm to Market 314/S Oak St toward Park Row
 Turn right onto Farm to Market 16 E/W Main St
 Take the 3rd left onto TX-110 N/N Maple St
 Continue to follow TX-110 N
 Turn right onto Co Rd 1805
 Continue onto Farm-To-Market 1805
 Sharp right onto Sky Ranch Rd
 Destination will be on the right

The Farmhouse

1125 South Oak Street Van, TX 75790 (903) 963-7077

DEPARTING SKY RANCH

 Exit through the Front Gate and turn left onto Sky Ranch Rd toward Farm-To-Market 1805
 Make a sharp left at the stop sign onto Farm-To-Market 1805.
 Drive 4.8 miles and turn left onto TX-110 S
 Drive 1.3 miles and turn right onto Farm to Market 16 W/W Main St.
 Drive .3 miles and turn left onto S. Oak Street / FM-16.

- 6. Drive 1.0 mile and the restaurant is on your left.
- o. Drive 1.0 mile and the restaurant is on your left.

RETURNING

Proceed north on Farm to Market 314/S Oak St toward Park Row
 Turn right onto Farm to Market 16 E/W Main St
 Take the 3rd left onto TX-110 N/N Maple St
 Continue to follow TX-110 N
 Turn right onto Co Rd 1805
 Continue onto Farm-To-Market 1805
 Sharp right onto Sky Ranch Rd
 Destination will be on the right

Soulman's Bar-B-Que

East Interstate Highway 20 Van, TX 75790 (903) 963-7777

DEPARTING SKY RANCH 1. Proceed west on Sky Ranch Rd toward Farm-To-Market 1805 2. Sharp left onto Farm-To-Market 1805 3. Slight left onto Co Rd 1805 N 4. Turn left onto TX-110 S 5. Turn right onto Farm to Market 16 W/W Main St 6. Turn left onto Farm to Market 314/S Oak St 7. Turn right onto I-20 Frontage Rd 8. Take the ramp onto I-20 W 9. Take exit 516 toward Wills Point 10. Merge onto I-20 Frontage Rd Destination will be on the left

RETURNING

Proceed east on I-20 Frontage Rd toward Farm to Market 47 S
 Take the 1st right onto Farm to Market 47 S
 Take the 1st left onto I-20 Frontage Rd
 Take the I-20 E ramp on the left
 Merge onto Interstate 20 E
 Take exit 540 toward Farm to Market Rd 314/Van/Edom
 Merge onto I-20 Frontage Rd
 Turn left onto Farm to Market 314
 Turn right onto Farm to Market 16 E/W Main St
 Take the 3rd left onto TX-110 N/N Maple St
 Continue to follow TX-110 N
 Turn right onto Farm. To-Market 1805
 Sharp right onto Sky Ranch Rd
 Destination will be on the right

Lindale, Texas





This map is provided as a complimentary service and in no way serves as an endorsement of any local business. Sky Ranch assumes no responsibility for the quality of service provided or product rendered from these establishments.

> Points of Interest 1. Wal-Mart Supercenter

- 2. DirectCARE Urgent Care
- 3. Chili's Grill & Bar

Wal-Mart Supercenter (24 hour)

105 Centennial Blvd. Lindale, TX 75771 (903) 882-0740

GOING

- 1. Head east on Sky Ranch Rd toward Moon Rd travel 2.1 miles
- 2. Turn right onto Farm to Market 1253 S travel 3.7 miles
- 3. Turn left onto TX-110 S/Van Hwy continue 2.7 miles
- 4. Turn left onto the I-20 E ramp go .4 miles
- 5. Merge onto Interstate 20 E travel 7.3 miles
- 6. Take exit 556 for US-69 toward Lindale/Tyler go .2 miles
- 7. Continue straight .2 miles
- 8. Turn left onto US-69 N go .5 miles
- 9. Take the 2nd right onto Centennial Blvd
- Destination will be on the right

RETURNING

- 1. Head west on Centennial Blvd toward S Main St
- 2. Turn left onto S Main St go .5 miles
- 3. Turn right to merge onto I-20 W continue 7.7 miles 4. Take exit 548 toward TX-110/Carroll/Van go .2 miles
- 5. Merge onto County Rd 440 go .2 miles
- 6. Turn right onto TX-110 N/Van Hwy travel 2.7 miles
- 7. Turn right onto Farm to Market 1253 N continiue 3.7 miles 8. Turn left onto Sky Ranch Rd Destination will be 2.1 miles on the left

DirectCARE - Lindale (Urgent Care-limited hours)

3203 S. Main Lindale, Texas 75771 Phone: (903) 266-4000 Monday-Friday 7:00 a.m.-7:30 p.m. Saturday 9:00 a.m.-5:00 p.m. Sunday 1:00 p.m.-5:00 p.m.

GOING

1. Head east on Sky Ranch Rd toward Moon Rd-2.1 m 2. Turn right onto Farm to Market 1253 S-3.7 mi 3. Turn left onto TX-110 S/Van Hwy-2.7 mi 4. Turn left onto the I-20 E ramp-0.4 mi 5. Merge onto Interstate 20 E-7.3 mi 6. Take exit 556 for US-69 toward Lindale/Tyler-0.2 mi 7. Continue straight-0.2 mi 8. Turn left onto US-69 N-0.5 mi 9. Turn left onto W Centennial Blvd-0.2 mi 10. Make a U-turn-0.2 mi 11. Slight right-92 ft. Destination will be on the left

RETURNING

- 1. Head southeast on S Main St-49 ft.
- 2. Slight right onto S Main St-0.4 mi
- 3. Turn right to merge onto I-20 W-7.7 mi
- 4. Take exit 548 toward TX-110/Carroll/Van-0.2 mi
- 5. Merge onto County Rd 440-0.2 mi
- 6. Turn right onto TX-110 N/Van Hwy-2.7 mi
- 7. Turn right onto Farm to Market 1253 N-3.7 mi
- 8. Turn left onto Sky Ranch Rd-2.1 mi
- Destination will be on the left

Chili's Grill & Bar

3210 South Main Street Lindale, TX 75771 (903) 882-3227

GOING

- 1. Head east on Sky Ranch Rd toward Moon Rd 2.1 mi
- 2. Turn right onto Farm to Market 1253 S 3.7 mi
- 3. Turn left onto TX-110 S/Van Hwv 2.7 mi
- 4. Turn left onto the I-20 E ramp 0.4 mi
- 5. Merge onto Interstate 20 E 7.3 mi
- 6. Take exit 556 for US-69 toward Lindale/Tyler 0.2 mi
- 7. Continue straight 0.2 mi

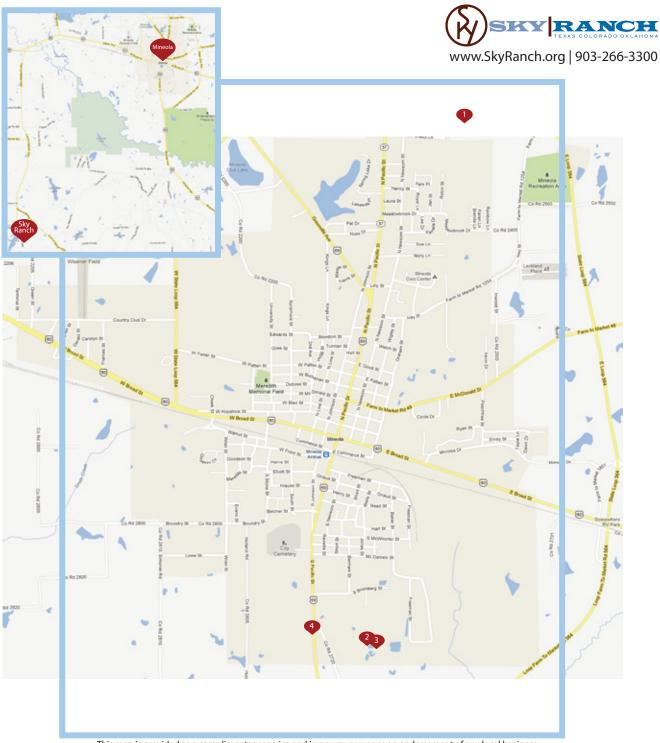
8. Turn left onto US-69 N - 0.5 mi Destination will be on the right

RETURNING

- 1. Head southeast on S Main St toward County Rd 472 0.4 mi
- 2. Turn right to merge onto I-20 W 7.7 mi
- 3. Take exit 548 toward TX-110/Carroll/Van 0.2 mi
- 4. Merge onto County Rd 440 0.2 mi
- 5. Turn right onto TX-110 N/Van Hwy 2.7 mi
- 6. Turn right onto Farm to Market 1253 N 3.7 mi
- 7. Turn left onto Sky Ranch Rd 2.1 mi

Destination will be on the left

Mineola, Texas



This map is provided as a complimentary service and in no way serves as an endorsement of any local business. Sky Ranch assumes no responsibility for the quality of service provided or product rendered from these establishments.

Points of Interest

- 1. Walmart Supercenter
- 2. East Texas Burger Company Restaurant
- 3. La Waffalata Cafe
- 4. Sonic Drive-In

Walmart Supercenter

135 Northeast Loop 564 Mineola, TX 75773

GOING

1. Head west on CR 448 toward FM 1805 travel .4 miles

- 2. Slight right onto FM 1805 travel .4 miles
- 3. Continue onto FM 1253 N and go 6.2 miles

4. Turn right only US 80 E travel 5.6 miles

- 5. Turn left onto N Pacific St continue 1.7 miles
- 6. Turn right onto NE Loop 564 destination will be on the left

RETURNING

1. Head west on NE Loop 564

2. Turn left onto TX 37 S travel 1 mile

3. Continue onto N Pacific St and go .8 miles

4. Turn right onto US 80 W/E Broad St and travel 5.6 miles

5. Turn left onto FM 1253 S and continue 6.2 miles

6. Continue onto FM 1805 and go .4 miles

7. Slight left onto CR 448/Sky Ranch Road destination will be .4 miles on your left

East Texas Burger Company

126 East Broad Street Mineola, TX 75773 (903) 569-3140

GOING

 Head west on Sky Ranch Rd toward Farm-To-Market 1805 – 0.4 mi
 Slight right onto Farm-To-Market 1805 – 0.4 mi
 Continue onto Farm to Market 1253 N – 6.2 mi
 Turn right onto US-80 E – 5.5 mi
 Destination will be on the right

RETURNING

1. Head west on US-80 W/E Broad St toward N Johnson St Continue to follow US-80 W – 5.5 mi 2. Turn left onto Farm to Market 1253 S – 6.2 mi 3. Continue onto Farm-To-Market 1805 – 0.4 mi 4. Slight left onto Sky Ranch Rd – 0.4 mi Destination will be on the right

La Waffalata

124 East Broad Street Mineola, TX 75773 (903) 569-9321

GOING

1. Head west on Sky Ranch Rd toward Farm-To-Market 1805 – 0.4 mi

2. Slight right onto Farm-To-Market 1805 – 0.4 mi

3. Continue onto Farm to Market 1253 N - 6.2 mi

4. Turn right onto US-80 E - 5.5 mi

Destination will be on the right

RETURNING

1. Head west on US-80 W/E Broad St toward N Johnson St Continue to follow US-80 W – 5.5 mi 2. Turn left onto Farm to Market 1253 S – 6.2 mi 3. Continue onto Farm-To-Market 1805 – 0.4 mi 4. Slight left onto Sky Ranch Rd – 0.4 mi Destination will be on the right

Sonic Drive-In

311 West Broad Street Mineola, TX 75773

GOING

1. Head west on CR 448 toward FM 1805 travel .4 miles

2. Slight right onto FM 1805 travel .4 miles

3. Continue onto FM 1253 N go 6.2 miles

4. Turn right onto US 80 E destination will be 5.3 miles on the right

RETURNING

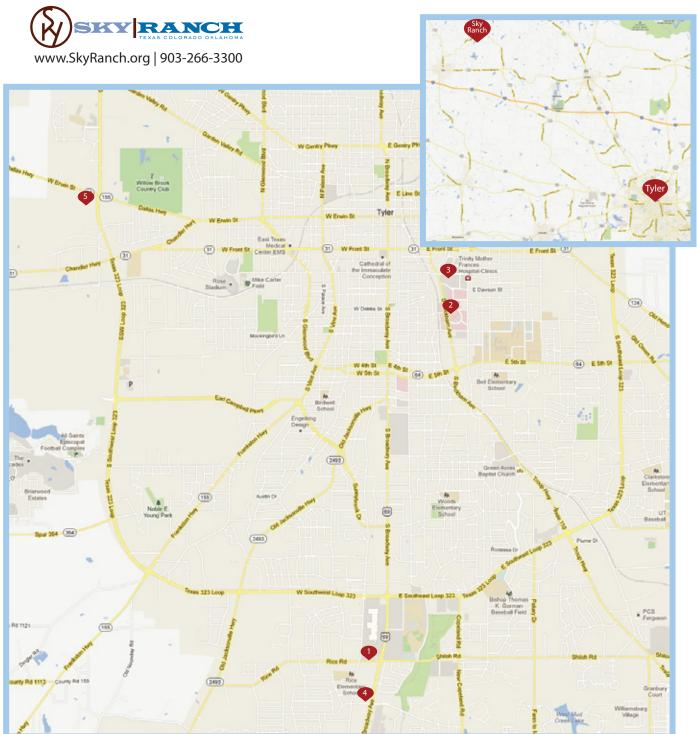
- 1. Head west on US 80 W/W Broad St travel 5.3 miles
- 2. Turn left onto FM 1253 S continue 6.2 miles

3. Continue onto FM 1805 travel .4 miles

4. Slight left onto CR 448/Sky Ranch Road destination will be .4 miles on the right

Tyler, Texas





This map is provided as a complimentary service and in no way serves as an endorsement of any local business. Sky Ranch assumes no responsibility for the quality of service provided or product rendered from these establishments.

Points of Interest

- 1. The Broadway Square Mall
- 2. East Texas Medical Center (Emergency Room)
- 3. Trinity Mother Frances (Emergency Room)
- 4. Walgreens 24 Hour Pharmacy
- 5. Wal-Mart Supercenter

Broadway Square Mall

4601 South Broadway Ave. Tyler, TX 75703 (903) 561-7055

GOING

1. Head east on CR 448/Sky Ranch Road travel 2.1 miles 2. Turn right on FM 1253 S go 3.7 miles 3. Turn left on TX 110 S travel 2.7 miles 4. Turn left on the I-20 E ramp go .4 miles 5. Merge onto I-20 E and travel 7.3 miles 6. Take exit 556 for US 69 go .3 miles 7. Turn right onto US 69 S continue 6.9 miles 8. Turn right onto Texas 323 Loop W travel 7.9 miles 9. Turn right onto S Broadway Ave destination will be on the right RETURNING 1. Head south on S Broadway Ave go .3 miles

2. Turn right onto Rice Road go .2 miles

- 3. Turn right onto Old Bullard Rd go .6 miles 4. Turn left onto W Southwest Loop 323 travel 7.7 miles
- 5. Turn left onto US 69 N go 7 miles
- 6. Turn left to merge onto I-20 W towards Dallas travel 7.7 miles 7. Take exit 548 toward TX 110/Carroll/Van go .2 miles

8. Merge onto CR 440 go .2 miles

9. Turn right onto TX-110/Van Hwy travel 2.7 miles

10. Turn right onto FM 1253 N go 3.7 miles

11. Turn left on CR 448/Sky Ranch Rd destination will be 2.1 miles on the left

East Texas Medical Center Tyler (Emergency Room)

1000 South Beckham

Tyler, TX 75701 (903) 597-0351

GOING

- 1. Head east on CR 448/Sky Ranch Rd go 2.1 miles
- 2. Turn right onto FM 1253 S go 3.7 miles
- 3. Turn left onto TX 110 S/Van Hwy go 2.7 miles
- 4. Turn left onto the I-20 E ramp go .2 miles

5. Merge onto I-20 E travel 7.3 miles

- 6. Take exit 556 for US 69 travel .3 miles
- 7. Turn right onto US 69 S travel 8.6 miles
- 8. Continue onto W Gentry Pkwy travel 1.5 miles
- 9. Turn right onto N Beckham Ave destination will be .7 miles on the left

RETURNING

1. Head north on S Beckham Ave go .7 miles

2. Turn left onto E Gentry Pkwy go 3.3 miles

- 3. Continue onto US 69N/Mineola Hwy travel 7 miles
- 4. Turn left to merge onto I-20 W towards Dallas travel 7.7 miles
- 5. Take exit 548 toward TX 110/Carroll/Van go .2 miles
- 6. Merge onto CR 440 go .2 miles
- 7. Turn right onto TX 110 N/Van Hwy go 2.7 miles

8. Turn right onto FM 1253 N travel 3.7 miles

9. Turn left onto CR 448/Sky Ranch Rd destination will be 2.1 miles on the left

Trinity Mother Frances (Emergency Room)

800 E. Dawson Tyler, Texas 75701 (903) 593-8441

GOING

- 1. Head east on CR 448/Sky Ranch Road travel 2.1 miles
- 2. Turn right on FM 1253 S go 3.7 miles
- 3. Turn left on TX 110 S travel 2.7 miles
- 4. Turn left on the I-20 E ramp go .4 miles
- 5. Merge onto I-20 E and travel 7.3 miles
- 6. Take exit 556 for US 69 go .3 miles
- 7. Turn right onto US 69 S continue 8.6 miles
- 8. Continue on to W Gentry Pkwy travel 1.5 miles
- 9. Turn right onto N Beckham Ave travel 1.3 miles
- 10. Turn left on E Dawson St destination will be on the left

RETURNING

- 1. Head west on E Dawson St
- 2. Turn left onto E Gentry Pkwy travel 3.3 miles
- 3. Continue onto US 69 N/Mineola Hwy travel 7 miles
- 4. Turn left to merge onto I-20 W toward Dallas continue 7.7 miles
- 5. Take exit 548 toward TX 110/Carroll/Van go .2 miles
- 6. Merge onto CR 440 go .2 miles
- 7. Turn right onto TX-110/Van Hwy travel 2.7 miles
- 8. Turn right onto FM 1253 N go 3.7 miles
- 9. Turn left on CR 448/Sky Ranch Rd destination will be 2.1 miles on the left

Walgreens 24 Hour Pharmacy

5415 Broadway Ave Tyler TX 75703 903-939-9298

GOING

- 1. Head east on CR 448/Sky Ranch Road travel 2.1 miles
- 2. Turn right on FM 1253 S go 3.7 miles
- 3. Turn left on TX 110 S travel 2.7 miles
- 4. Turn left on the I-20 E ramp go .4 miles
- 5. Merge onto I-20 E and travel 7.3 miles
- 6. Take exit 556 for US 69 go .3 miles
- 7. Turn right onto US 69 S continue 8.6 miles
- 9. Turn right onto N Glenwood Blvd travel 2.6 miles
- 10. Continue onto W 5th St go .3 miles
- 11. Turn right onto S Broadway Ave destination will be 2.8 miles on the right

RETURNING

- 1. Head north on S Broadway Ave travel 6.1 miles
- 2. Turn left onto W Gentry Pkwy travel 2.8 miles
- 3. Continue onto US 69/Mineola Hwy travel 7 miles
- 4. Turn left to merge onto I-20 W towards Dallas travel 7.7 miles
- 5. Take exit 548 toward TX 110/Carroll/Van go .2 miles
- 6. Merge onto CR 440 go .2 miles
- 7. Turn right onto TX 110 N/Van Hwy travel 2.7 miles
- 8. Turn right onto FM 1253 N go 3.7 miles
- 9. Turn left onto CR 448/Sky Ranch Road destination will be 2.1 miles on the left

Walmart SuperCenter

3820 Texas 64 Tyler TX 75704

GOING

- 1. Head east on CR 448/Sky Ranch Road travel 2.1 miles
- 2. Turn right on FM 1253 S go 3.7 miles
- 3. Turn left on TX 110 S travel 2.7 miles
- 4. Turn left on the I-20 E ramp go .4 miles
- 5. Merge onto I-20 E and travel 7.3 miles
- 6. Take exit 556 for US 69 go .3 miles
- 7. Turn right onto US 69 S continue 6.9 miles
- 8. Turn right onto Texas 323 Loop W go 2.3 miles destination is on the right

9. Turn left on CR 448/Sky Ranch Rd destination will be 2.1 miles on the left

RETURNING

- 1. Head east on W Erwin St travel 56 ft
- 2. Go left onto N Northwest Loop 323 go 2/3 miles

7. Turn right onto TX-110/Van Hwy travel 2.7 miles

3. Turn left onto US 69/Mineola Hwy go 7 miles

8. Turn right onto FM 1253 N go 3.7 miles

6. Merge onto CR 440 go .2 miles

4. Turn left to merge onto I-20 W toward Dallas continue 7.7 miles 5. Take exit 548 toward TX 110/Carroll/Van go .2 miles